

Little Rd - Medical / Retail Shell Space 5089 Little Rd, New Port Richey, FL 34655

For More Information:

813-254-6756 | EXT 22

Michael Braccia, P.A. | mike@baystreetcommercial.com
Scott Shimberg | scott@baystreetcommercial.com





5089 Little Rd, New Port Richey, FL 34655

Executive Summary



OFFERING SUMMARY

Available SF: o SF

Lease Rate: Negotiable

Lot Size: 81,829 SF

Year Built: 2022

Building Size: 4,991 SF

Zoning: C2

Market: Tampa-St

Petersburg-

Clearwater

Traffic Count: 40,000

PROPERTY OVERVIEW

This 4,991 SF Little Road medical office has been recently leased to Baycare Medical Group for a new 7 year term and the tenant has recently completed their interior tenant improvements for a primary care medical facility. Lease commencement was June 27, 2022 and the expiration date is June 30, 2029. This medical condo unit, Unit B, is located within a 9,982 SF building (Units A & B). The condominium consists of three (3) Units; Units A, B and C. This 1.88 acre condominium complex offers a 6 space per 1000 SF parking ratio, making it ideal for high traffic practitioners as the site is located seconds from River Crossings Shopping Center, one of the busiest Publix shopping centers in the area. Other neighbors include Starbucks, McDonalds, Monticciolo Family Dentistry, Prestige Dermatology, Verizon Wireless, and Dunkin Donuts. The Year 1 Net Operating Income is \$99,820 with 3% annual escalation throughout term with no rent holiday. The tenant funded their own interior buildout and enjoys a below market rent; offering added longterm security to a new owner.

LOCATION OVERVIEW

Located in the New Port Richey area east of US 19 and north of State Road 54 with close proximity to the Suncoast, offering easy access to all surrounding areas.









5089 Little Rd, New Port Richey, FL 34655

Additional Photos











5089 Little Rd, New Port Richey, FL 34655

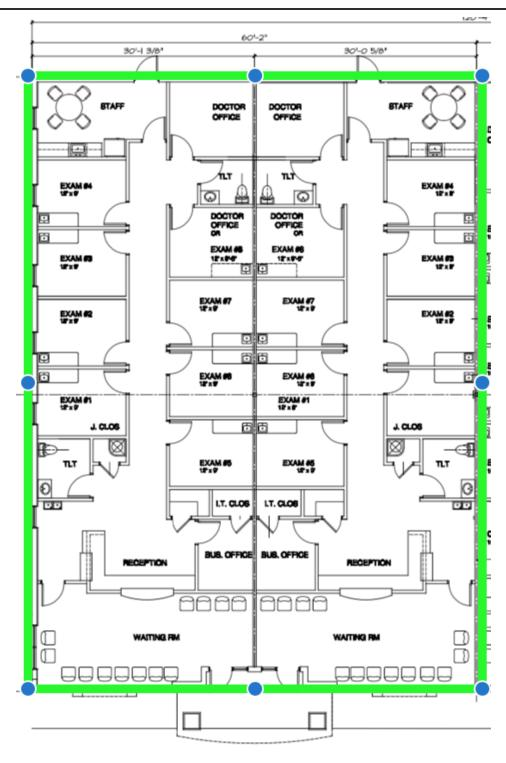
Additional Photos

4 5



5089 Little Rd, New Port Richey, FL 34655

Floor Plans







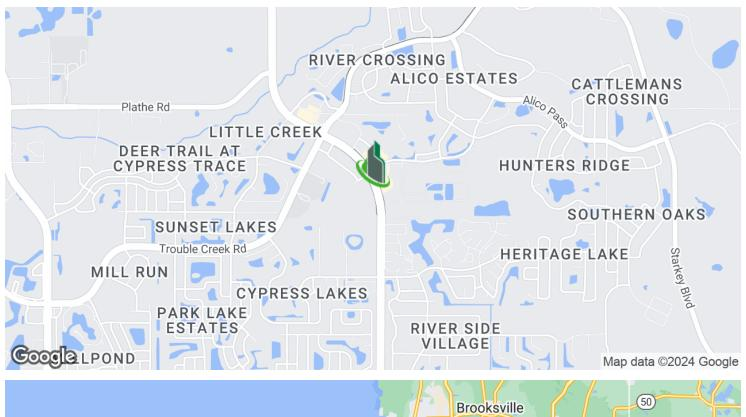
5089 Little Rd, New Port Richey, FL 34655

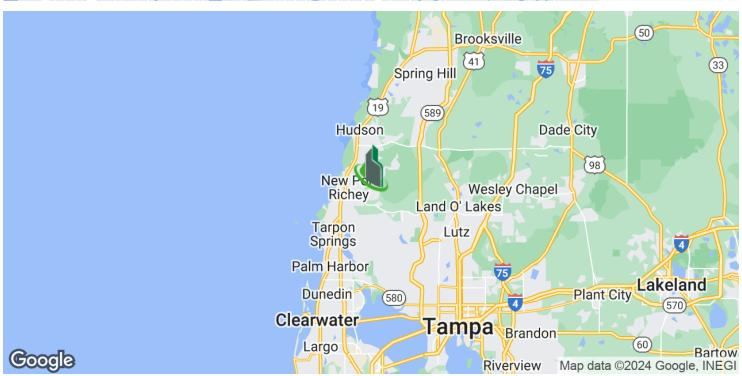
Site Plan



5089 Little Rd, New Port Richey, FL 34655

Location Maps





Bay Street Commercial | 611 West Bay Street | Tampa, FL 33606 | 813.625.2375 | www.baystreetcommercial.com

7

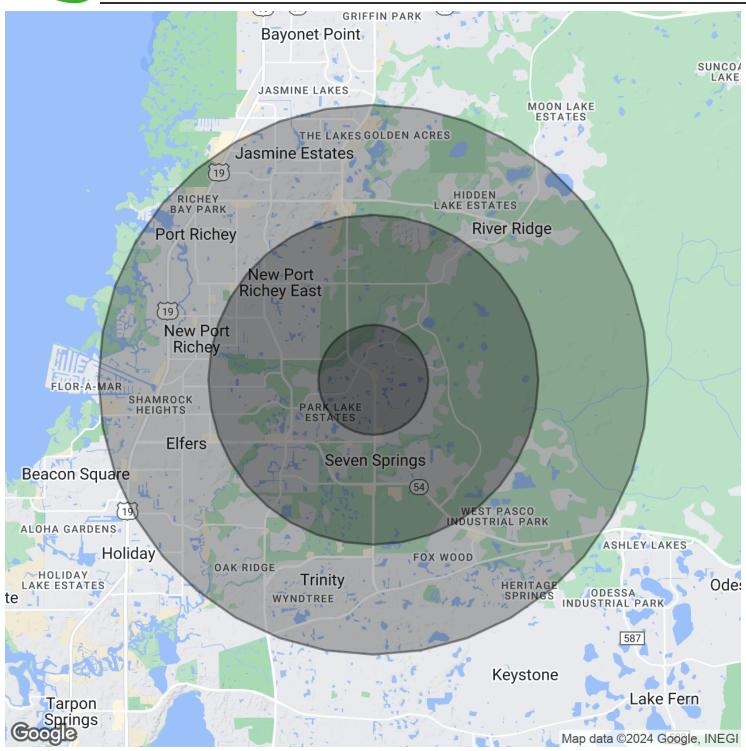




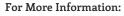


5089 Little Rd, New Port Richey, FL 34655

Demographics Map & Report











5089 Little Rd, New Port Richey, FL 34655

Demographics Map & Report

POPULATION	1 MILE	3 MILES	5 MILES
Total Population	7,945	50,413	132,431
Median age	51.0	48.0	44.4
Median age (Male)	50.6	46.4	42.7
Median age (Female)	50.7	49.3	45.6
HOUSEHOLDS & INCOME	1 MILE	3 MILES	5 MILES
Total households	3,509	21,710	55,829
# of persons per HH	2.3	2.3	2.4
Average HH income	\$57,074	\$56,282	\$54,763
Average house value	\$195,348	\$209,612	\$206,565
ETHNICITY (%)	1 MILE	3 MILES	5 MILES
Hispanic	4.2%	6.4%	8.0%
RACE	1 MILE	3 MILES	5 MILES
Total Population - White	7,499	46,780	122,786
% White	94.4%	92.8%	92.7%
Total Population - Black	60	861	2,904
% Black	0.8%	1.7%	2.2%
Total Population - Asian	218	1,192	2,644
% Asian	2.7%	2.4%	2.0%
Total Population - Hawaiian	0	9	108
% Hawaiian	0.0%	0.0%	0.1%
Total Population - American Indian	34	78	287
% American Indian	0.4%	0.2%	0.2%
Total Population - Other	69	746	1,716
% Other	0.9%	1.5%	1.3%

TRAFFIC COUNTS

Little Rd & Trouble Creek Rd 40,000/day

